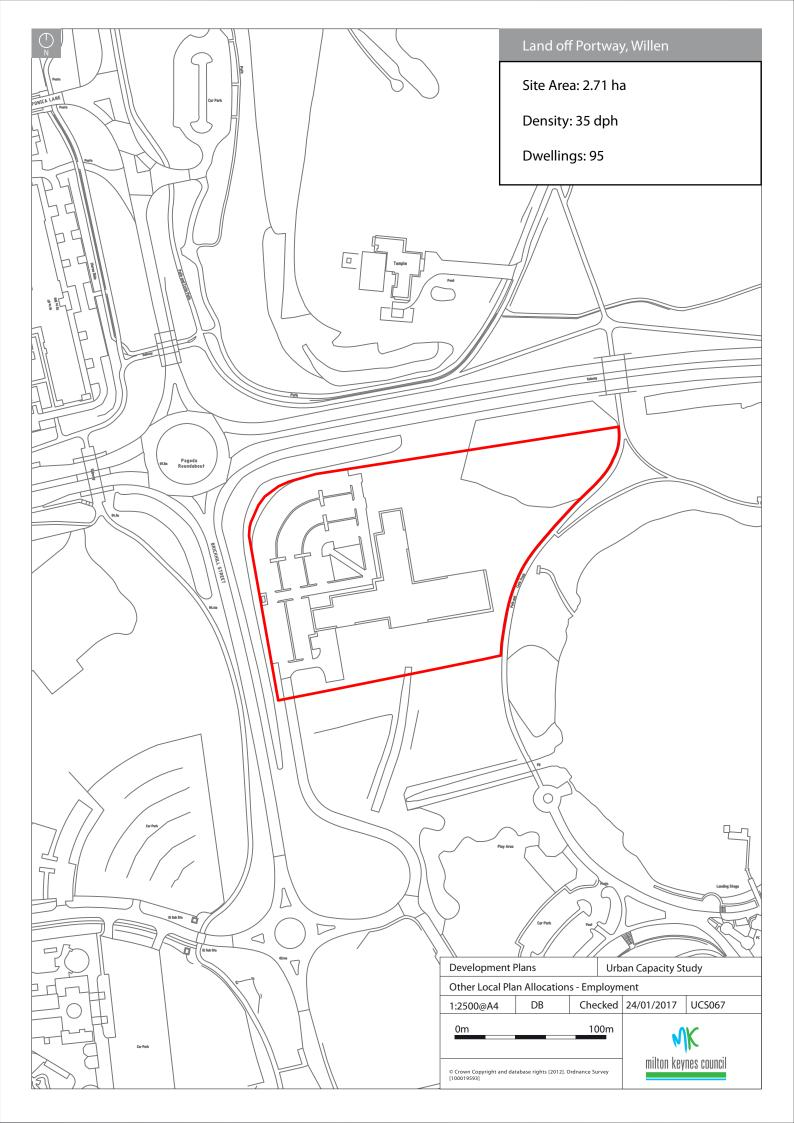
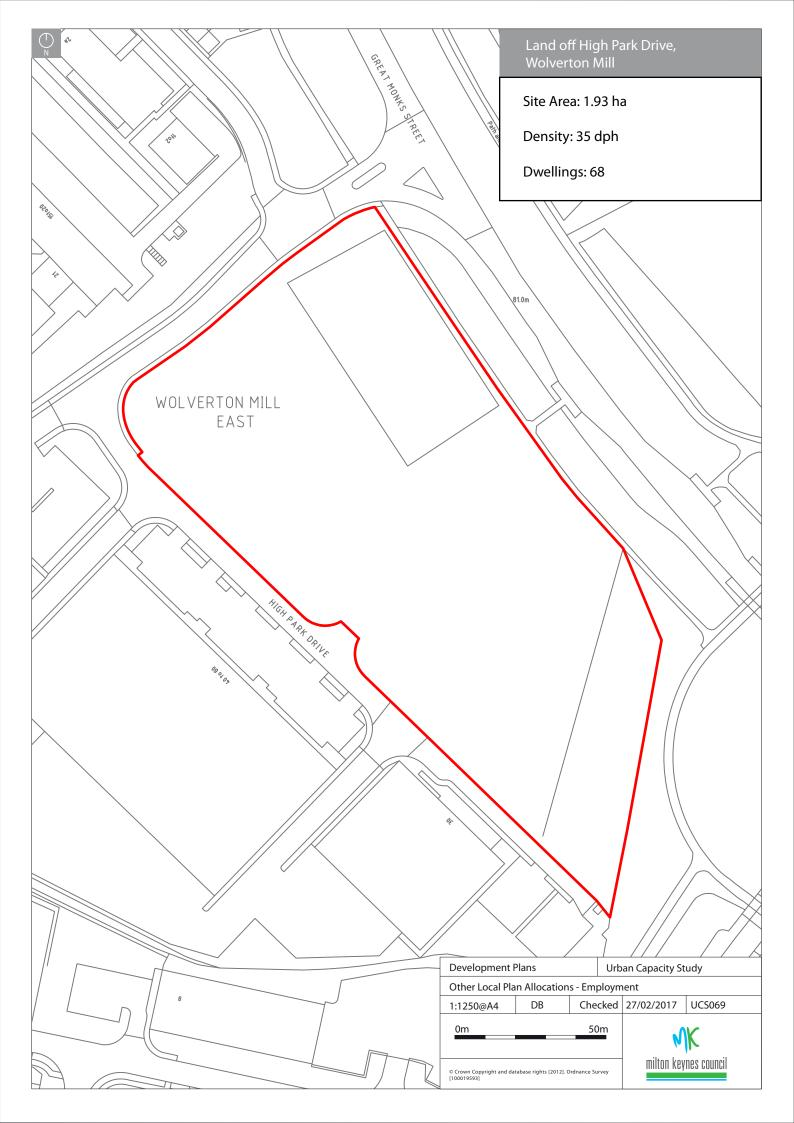
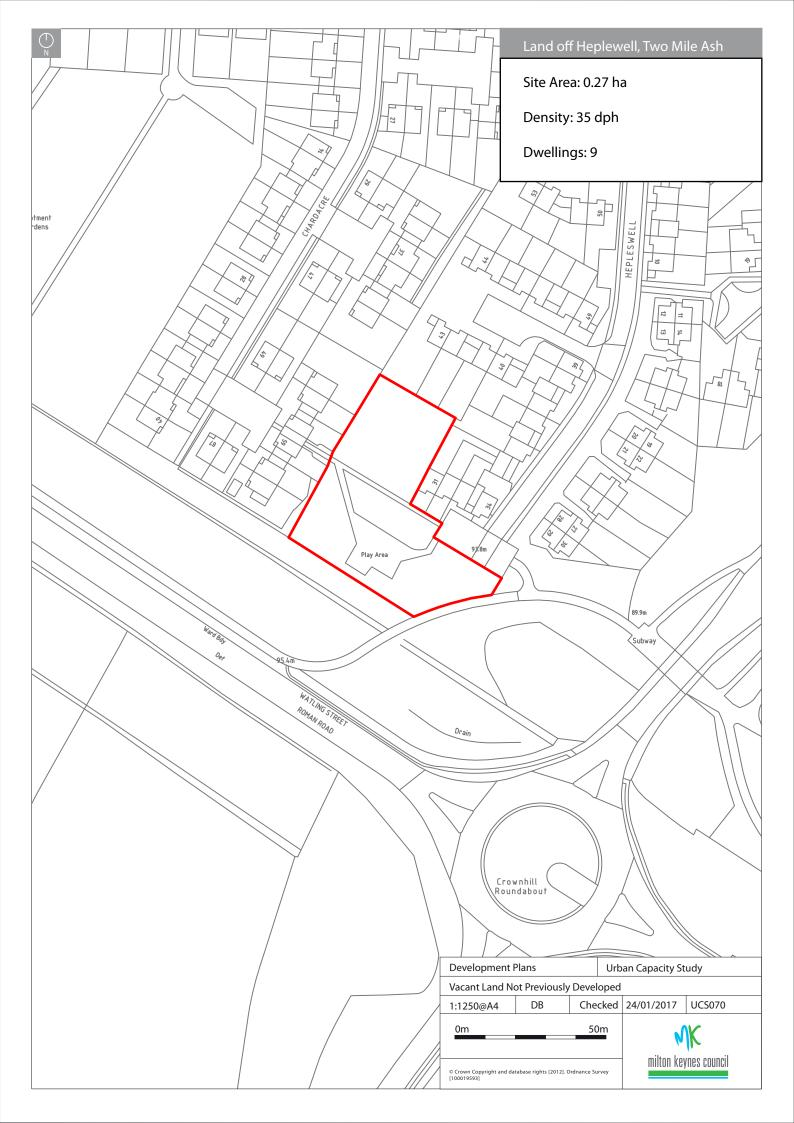


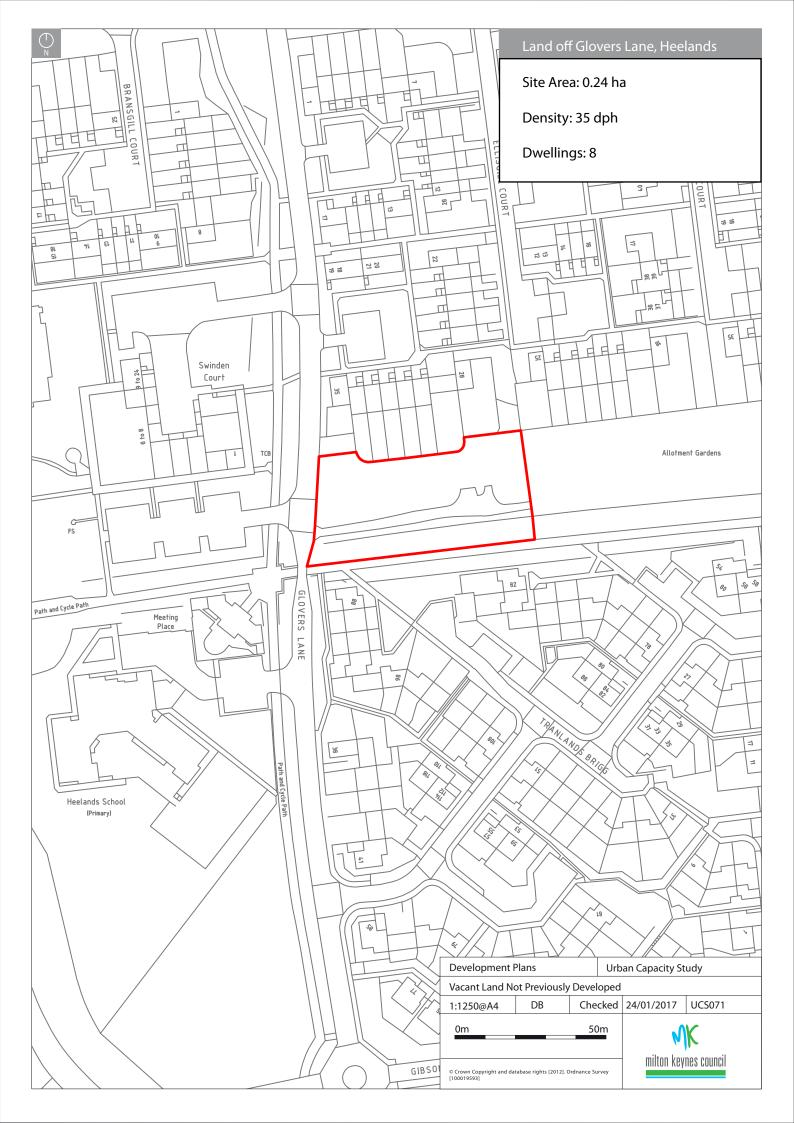
	Land off Brickhill Street, Willen
	Site Area: 1.05 ha
Pagoda Roundabout	Density: 35 dph
	Dwellings: 37
84.4m	Party
BRIC	
BRICKHILL STREET	
TREET	FB
	Play Area
	ther Local Plan Allocations - Employment
Sta	1250@A4 DB Checked 24/01/2017 UCS066
P_{A}	0m 50m NK
El Sub Sta	rown Copyright and database rights (2012). Ordnance Survey 0019593)

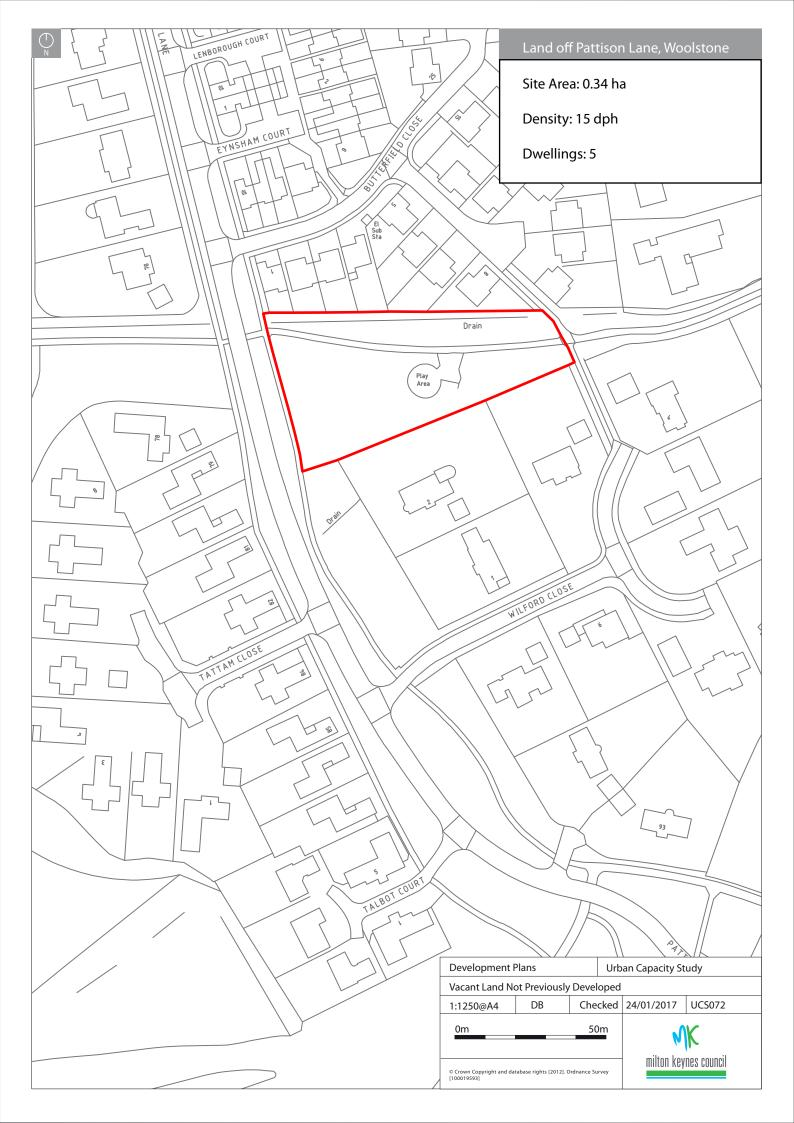


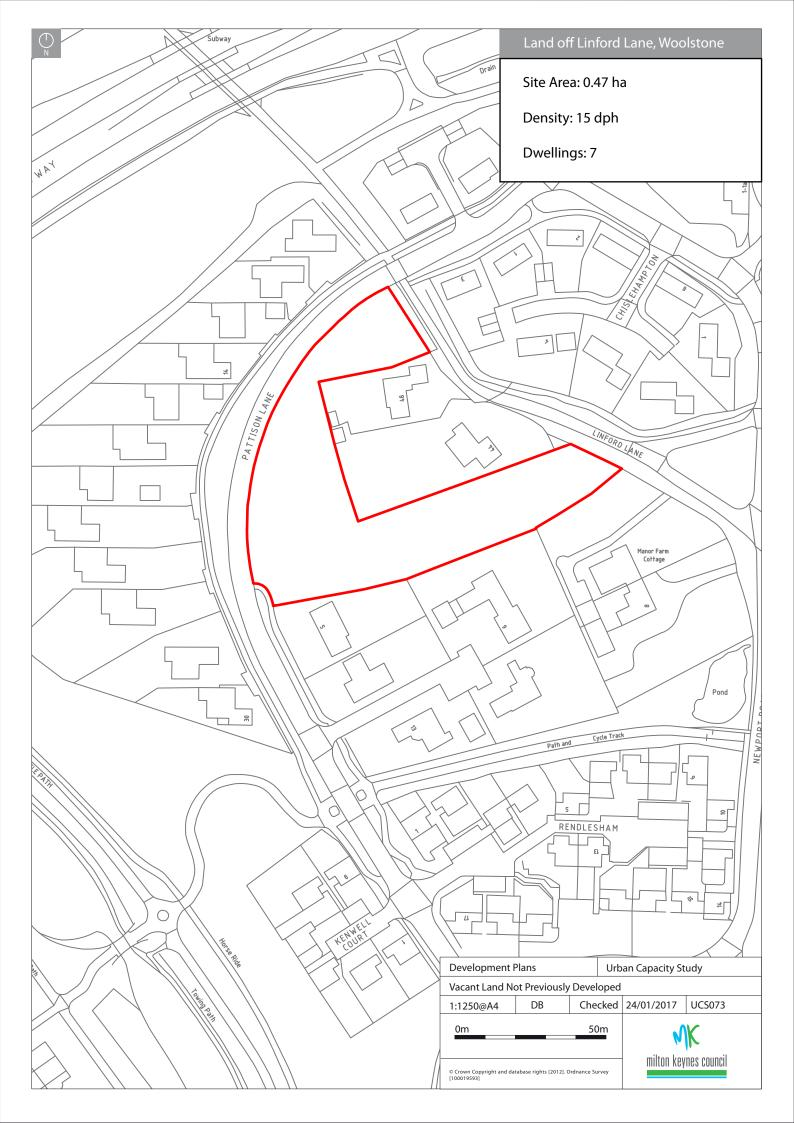
	Land off Stratford Road, Wolverton
	Site Area: 1.91 ha
	Density: 35 dph
	Dwellings: 67
	Lodge
	Weir
	Pipeline
65.8m STRATFORD ROM	ycle Track
85.8m	
T	
	Development Plans Urban Capacity Study
	Other Local Plan Allocations - Employment 1:1250@A4 DB Checked 24/01/2017 UCS068
	0m 50m
	milton keynes council
	© Crown Copyright and database rights [2012]. Ordnance Survey [100019593]

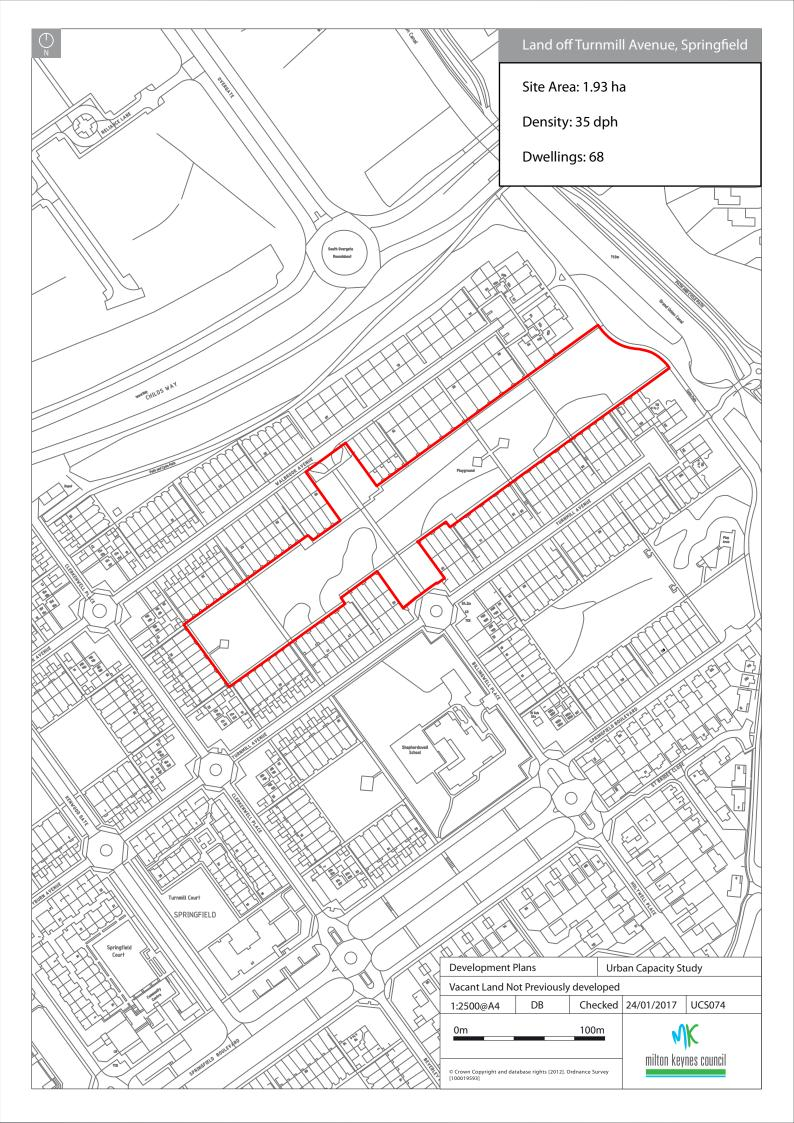


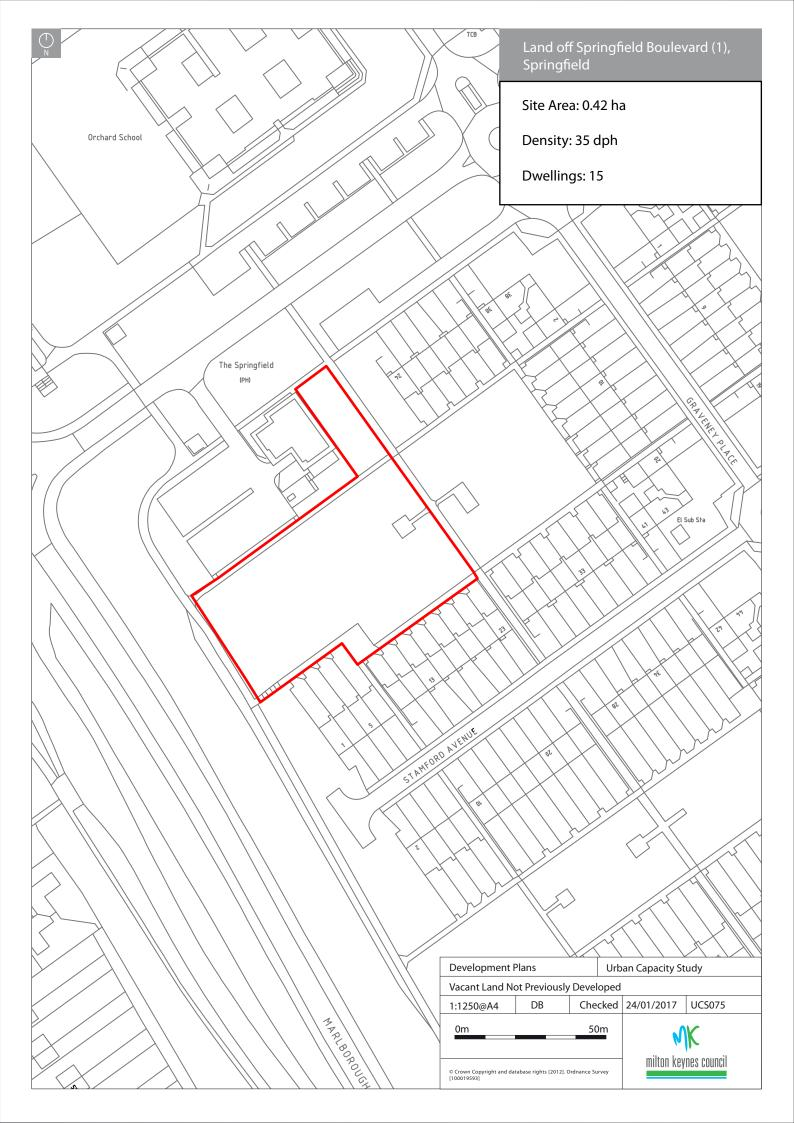




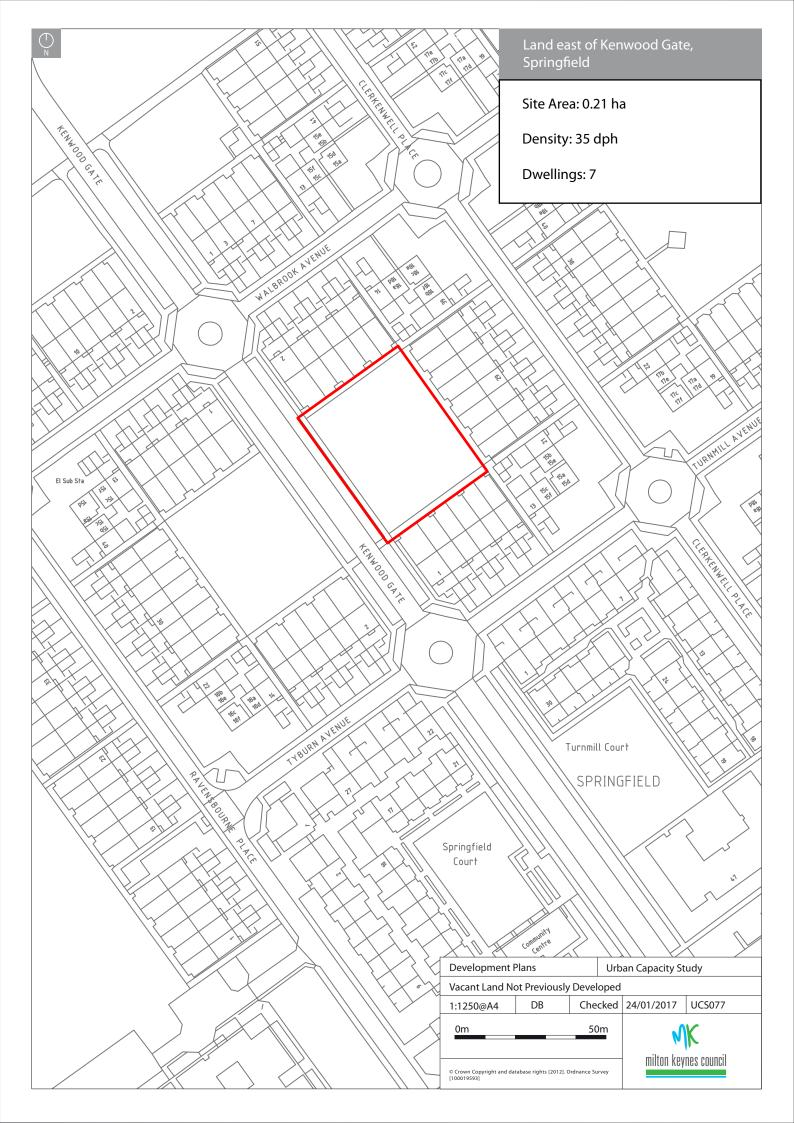


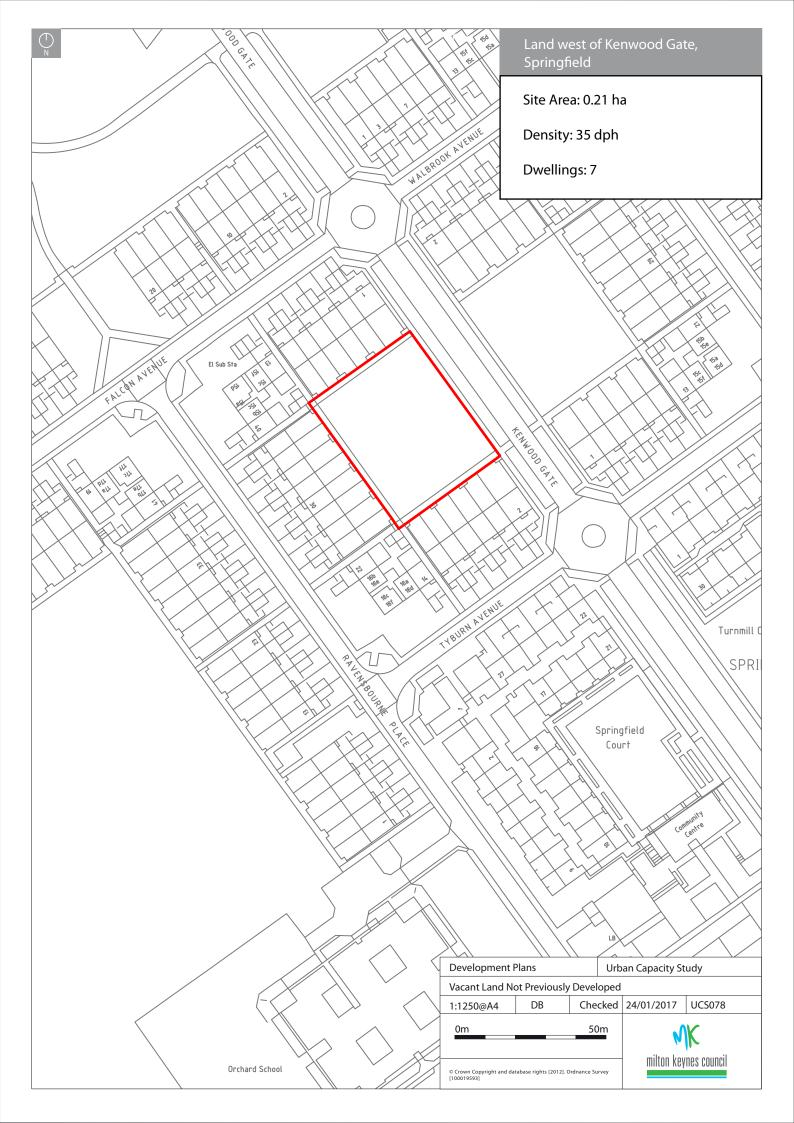


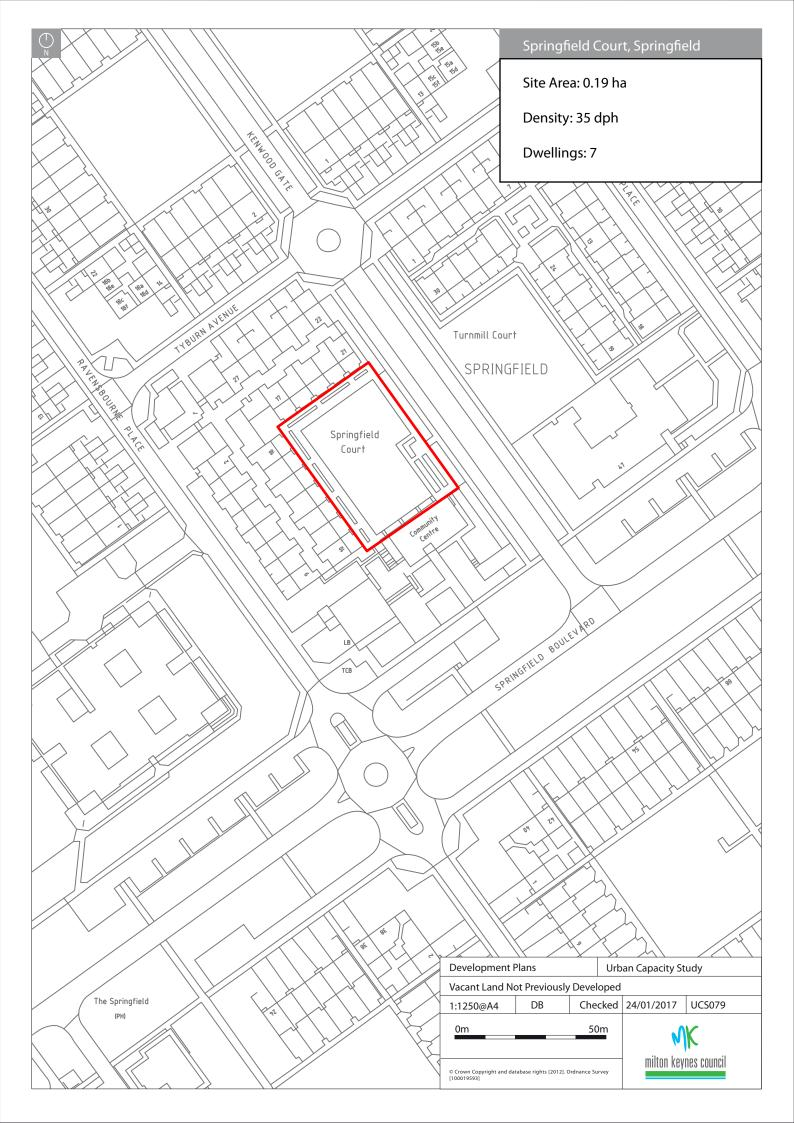


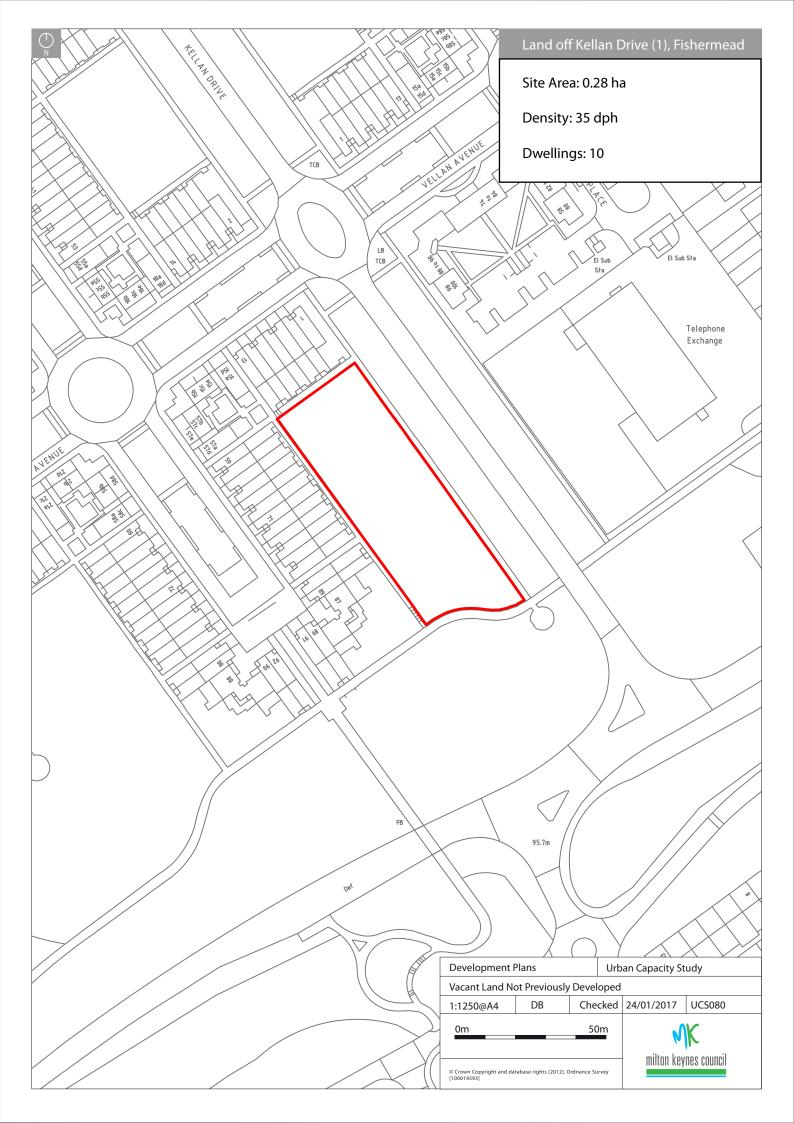


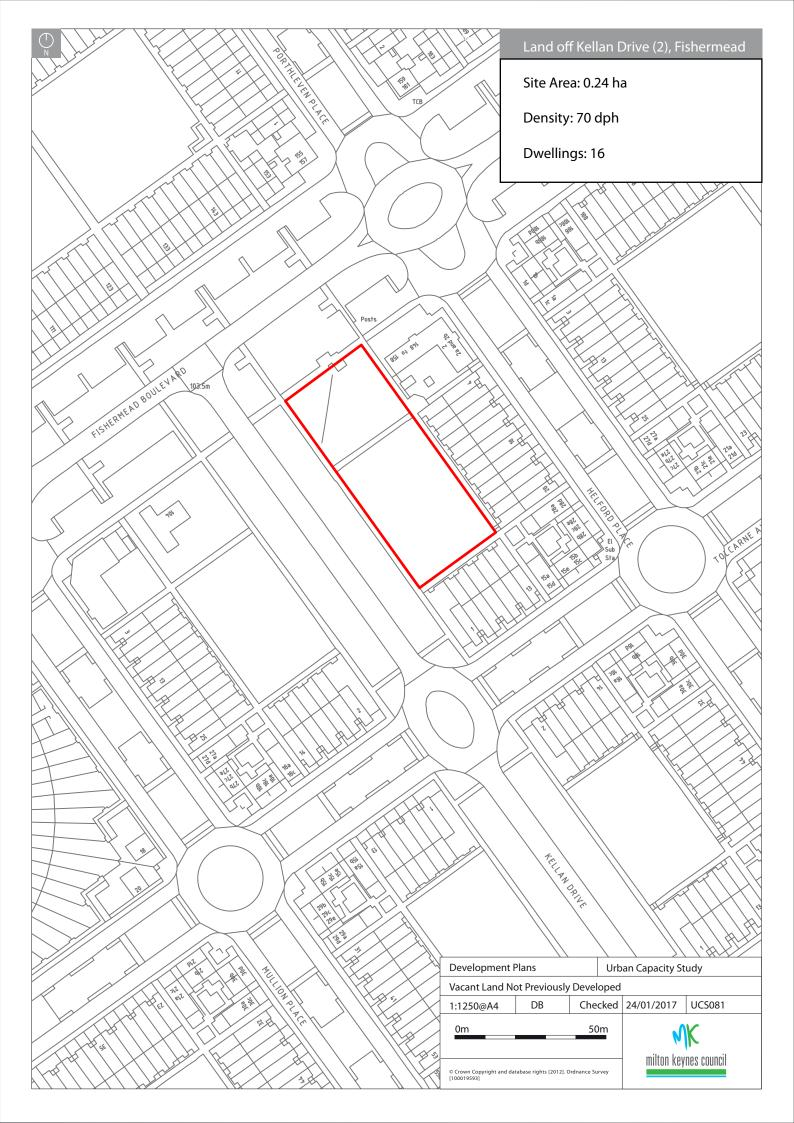


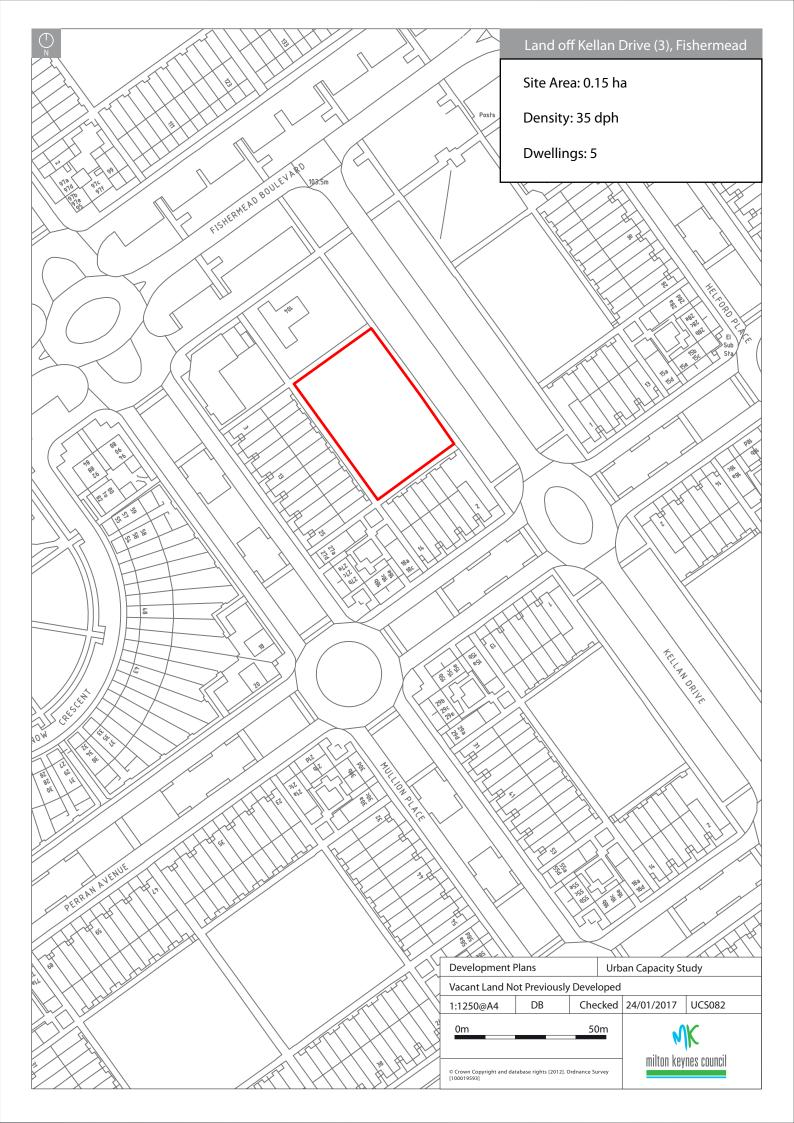


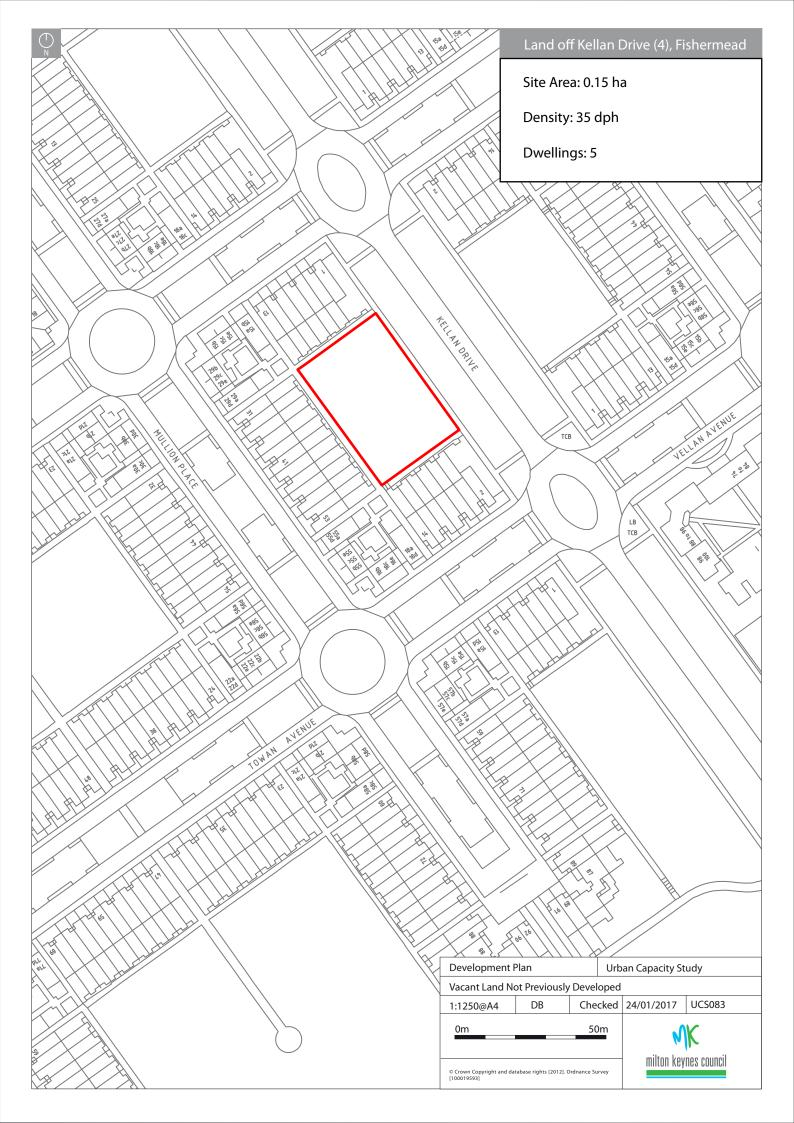




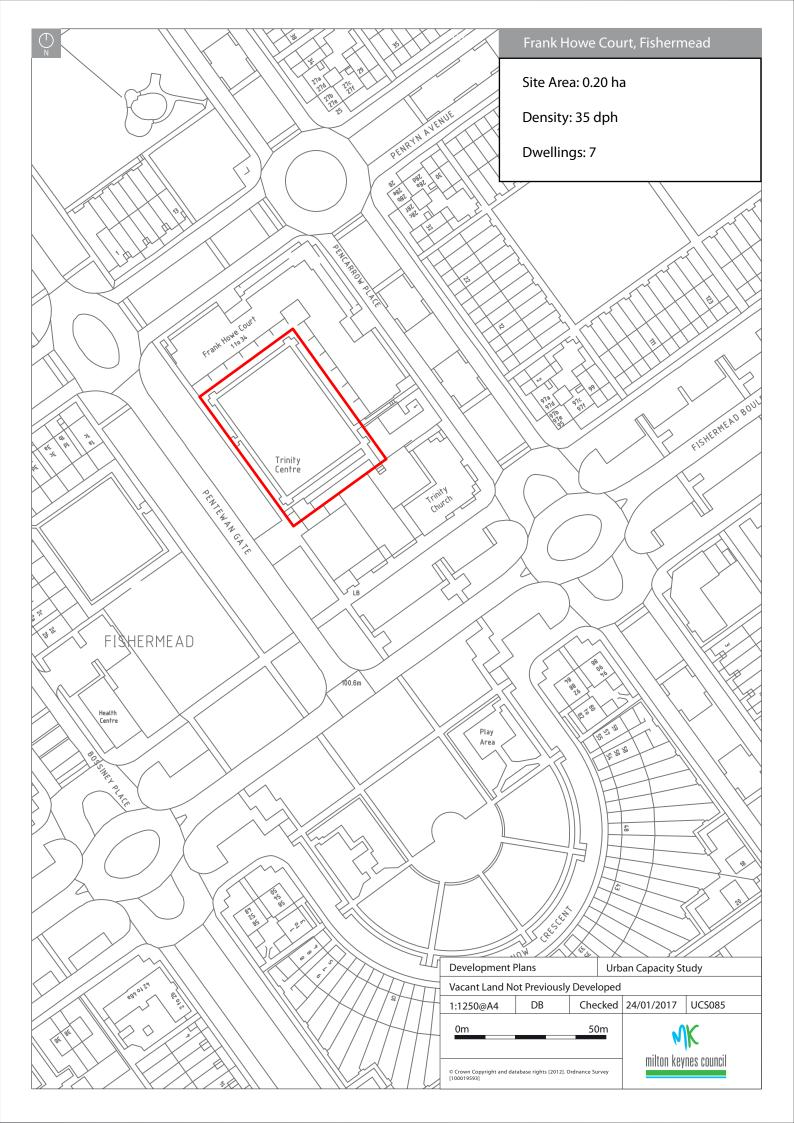


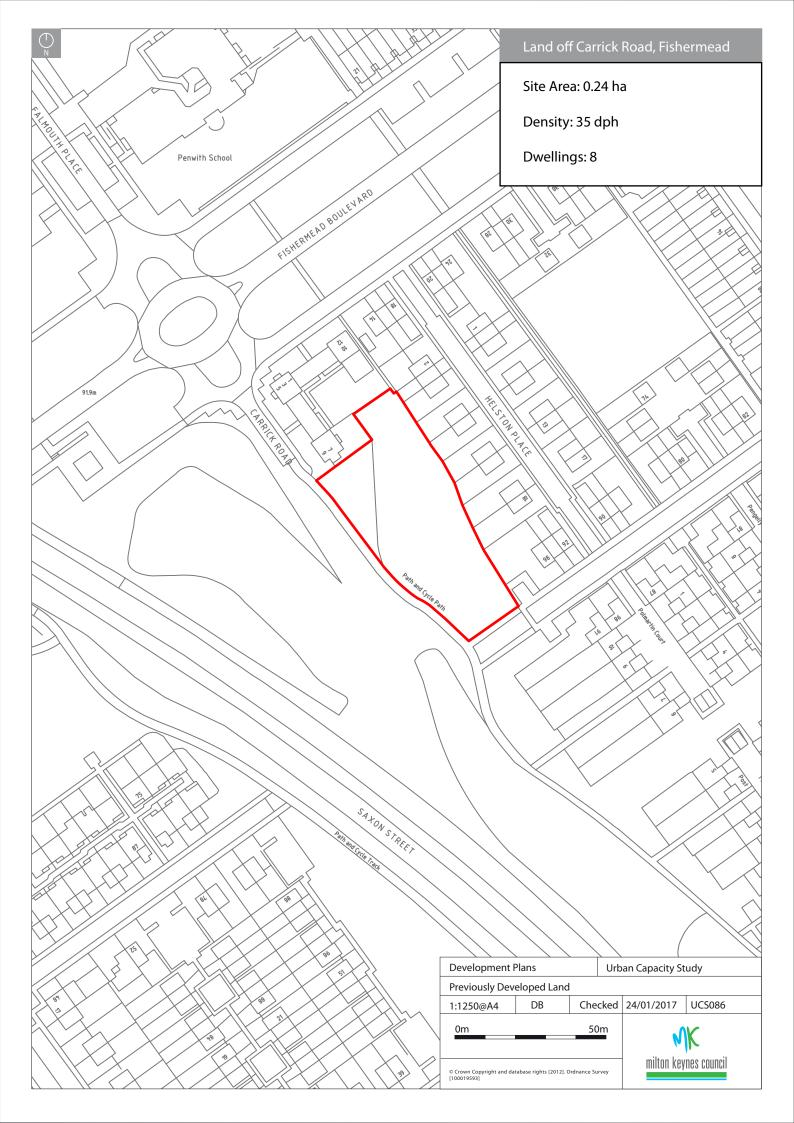


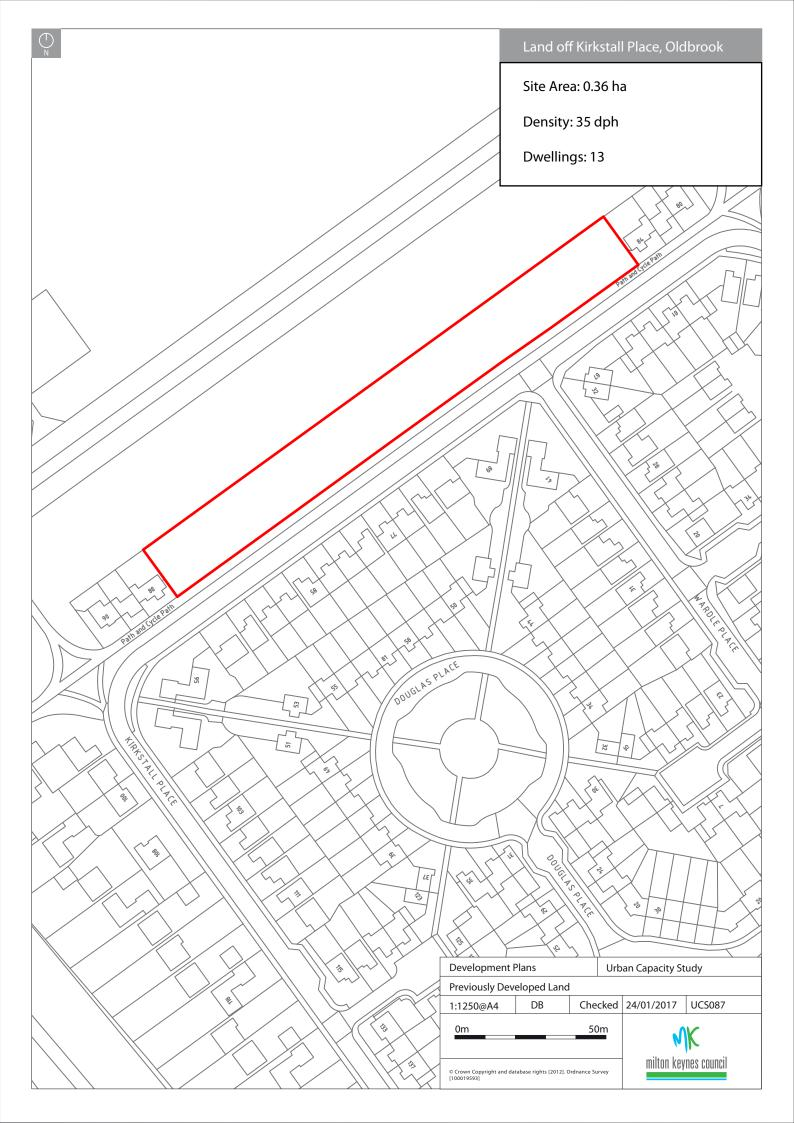




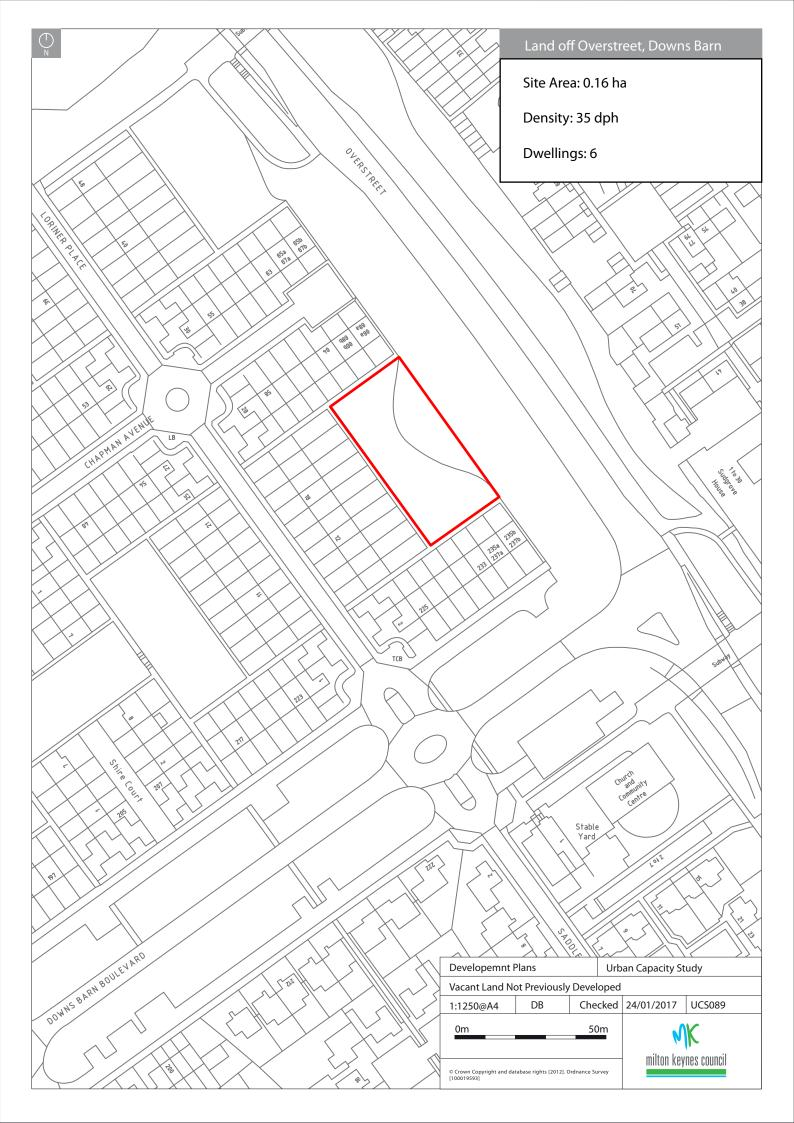


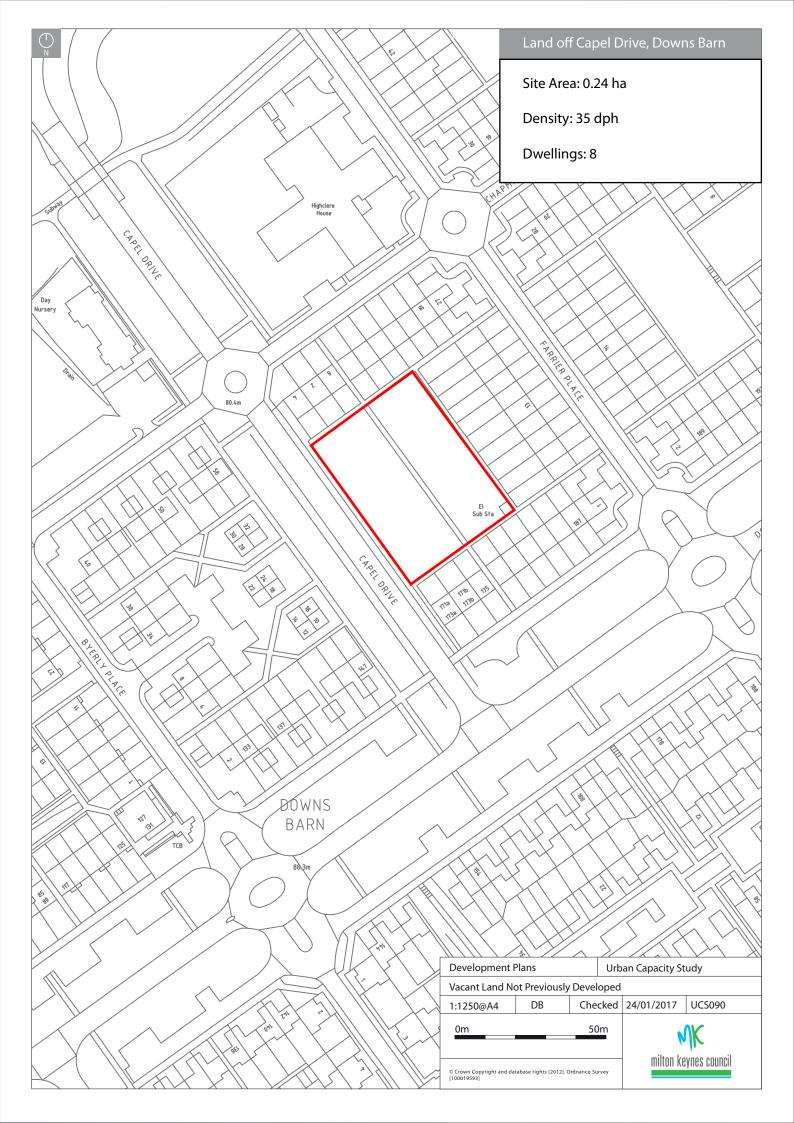


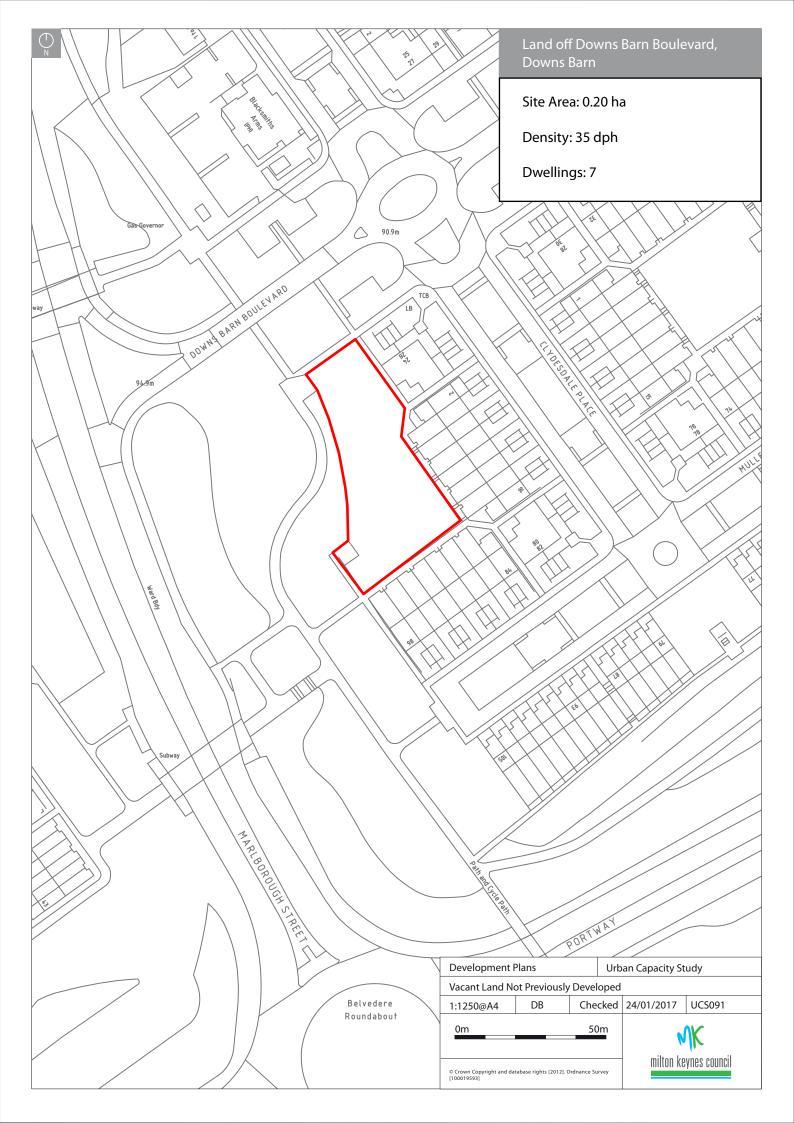


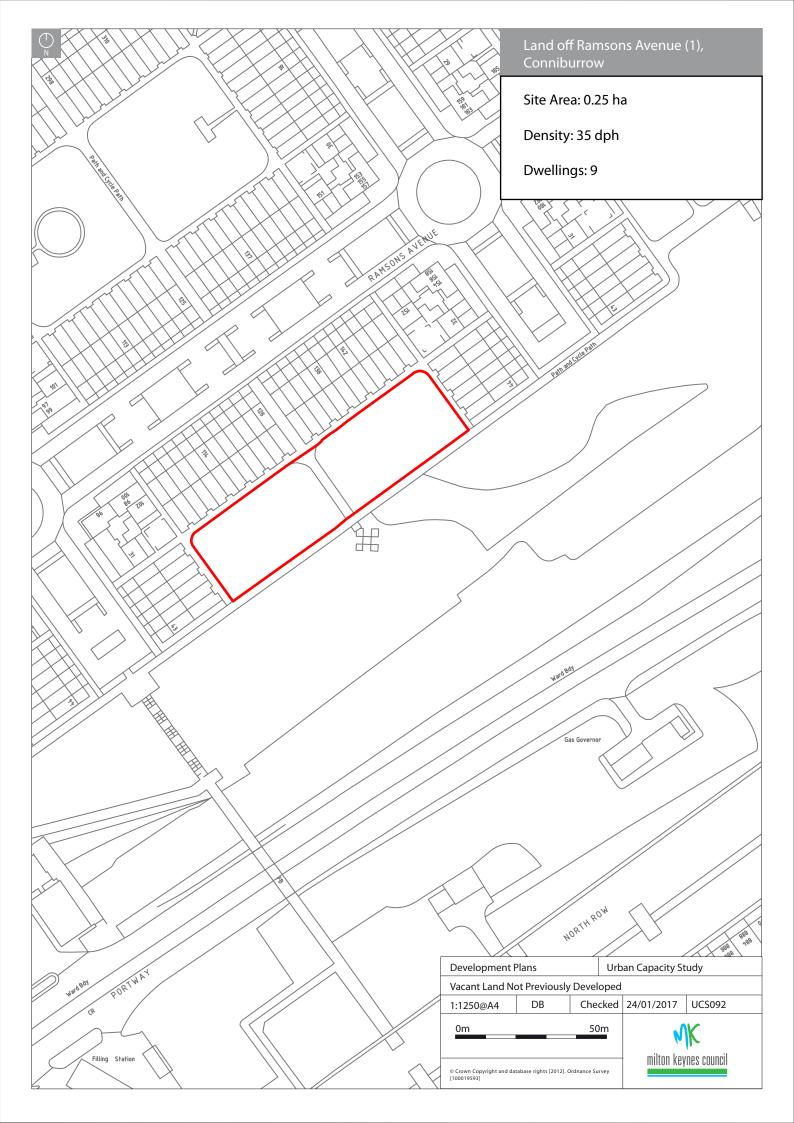


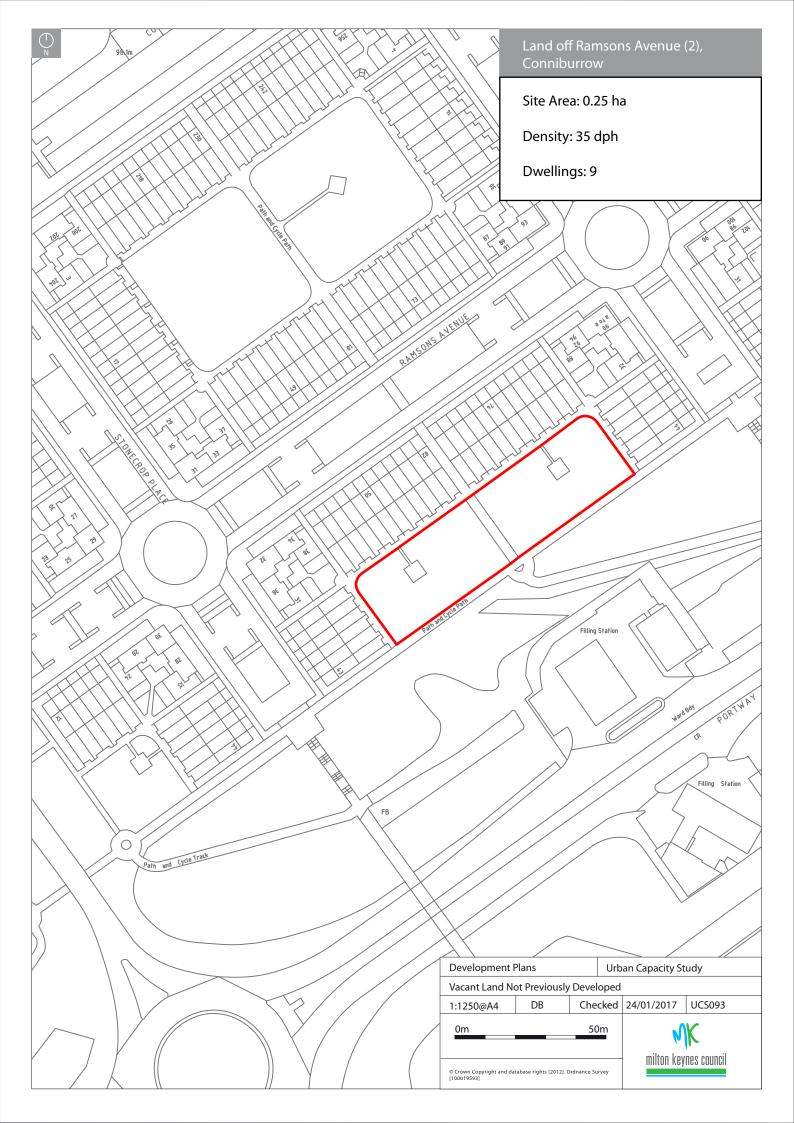


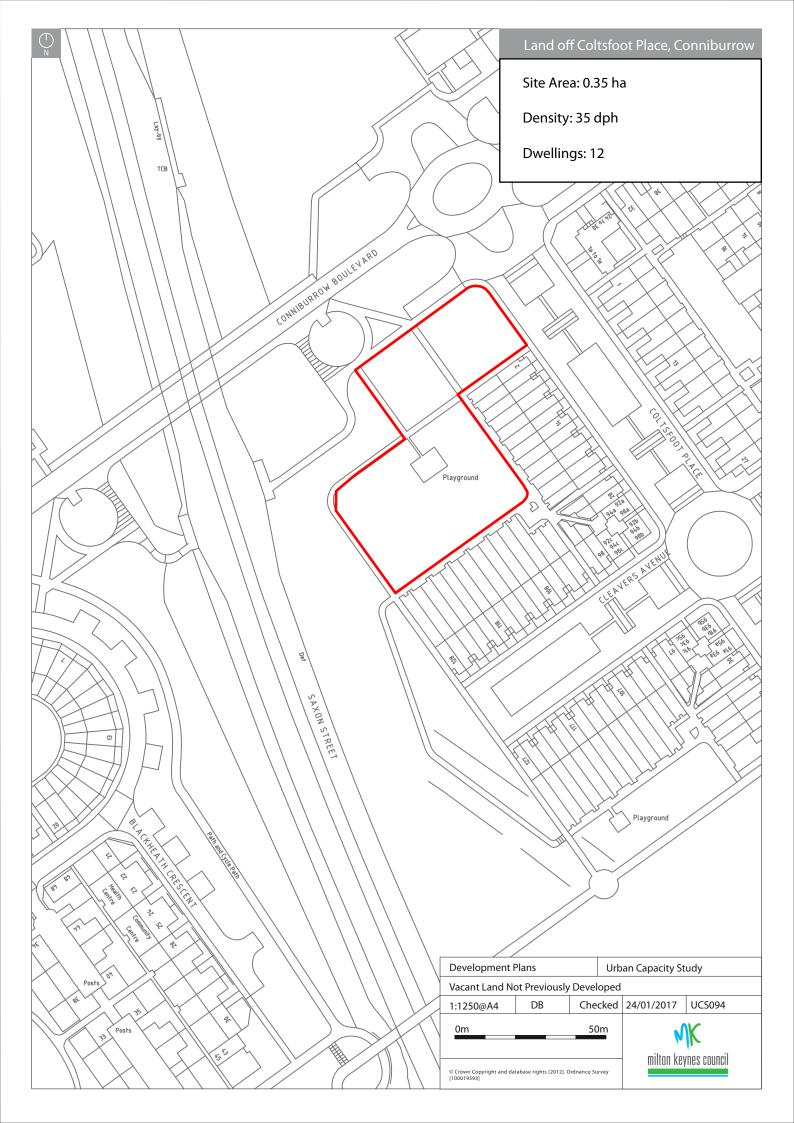




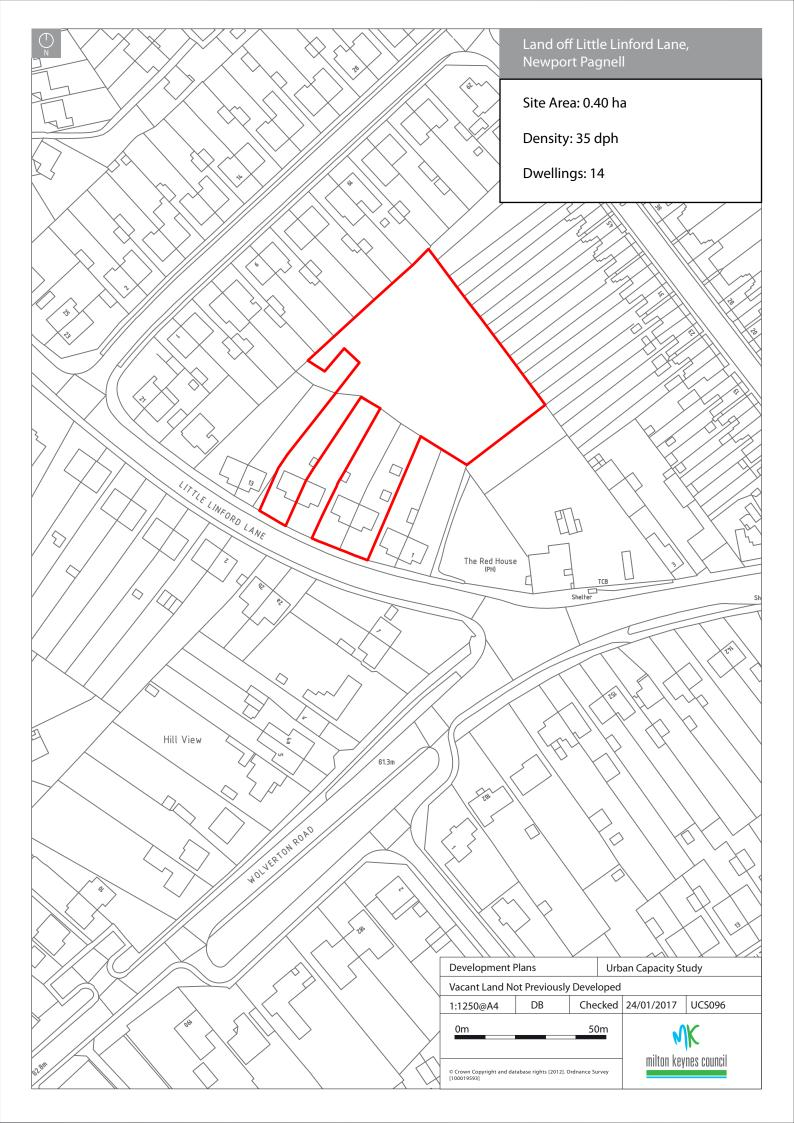


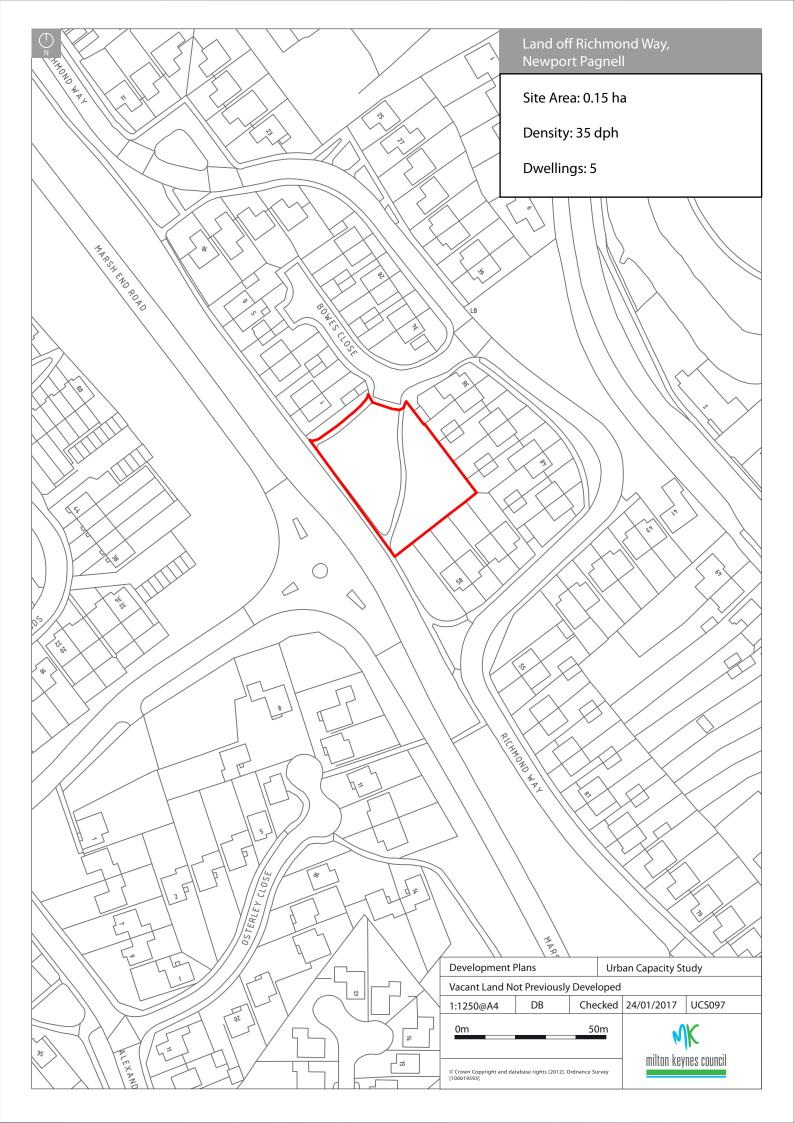






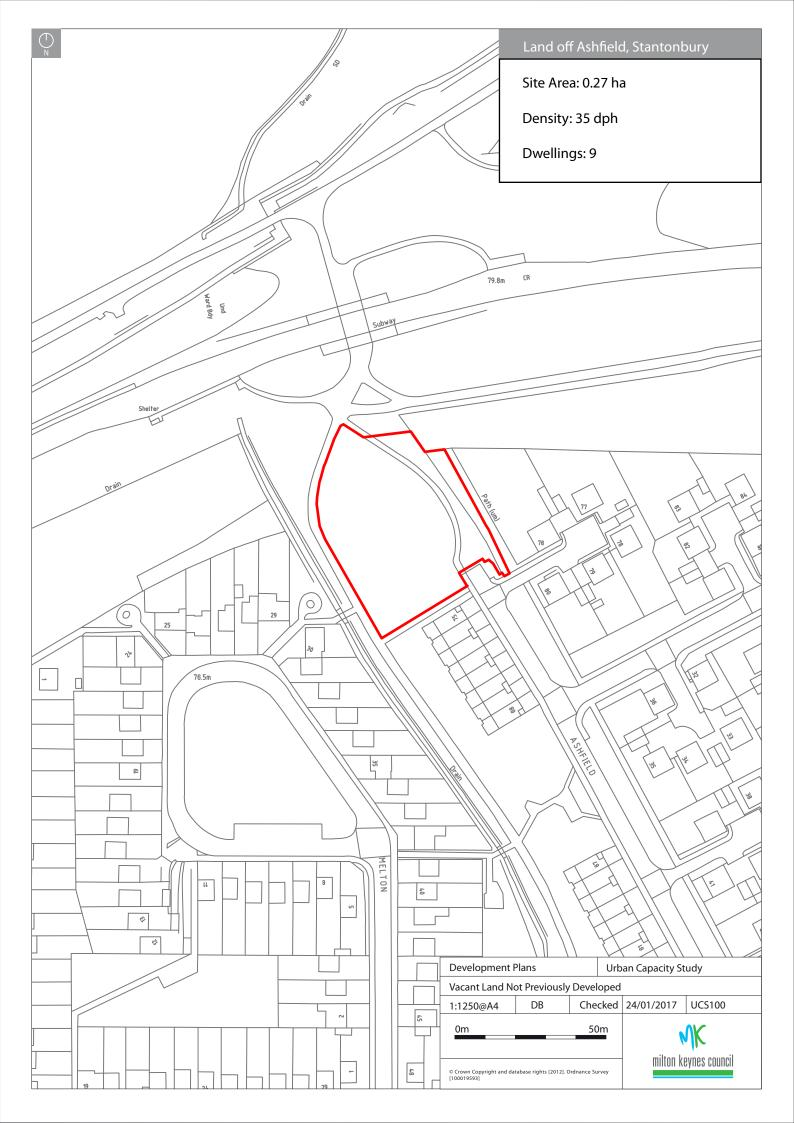


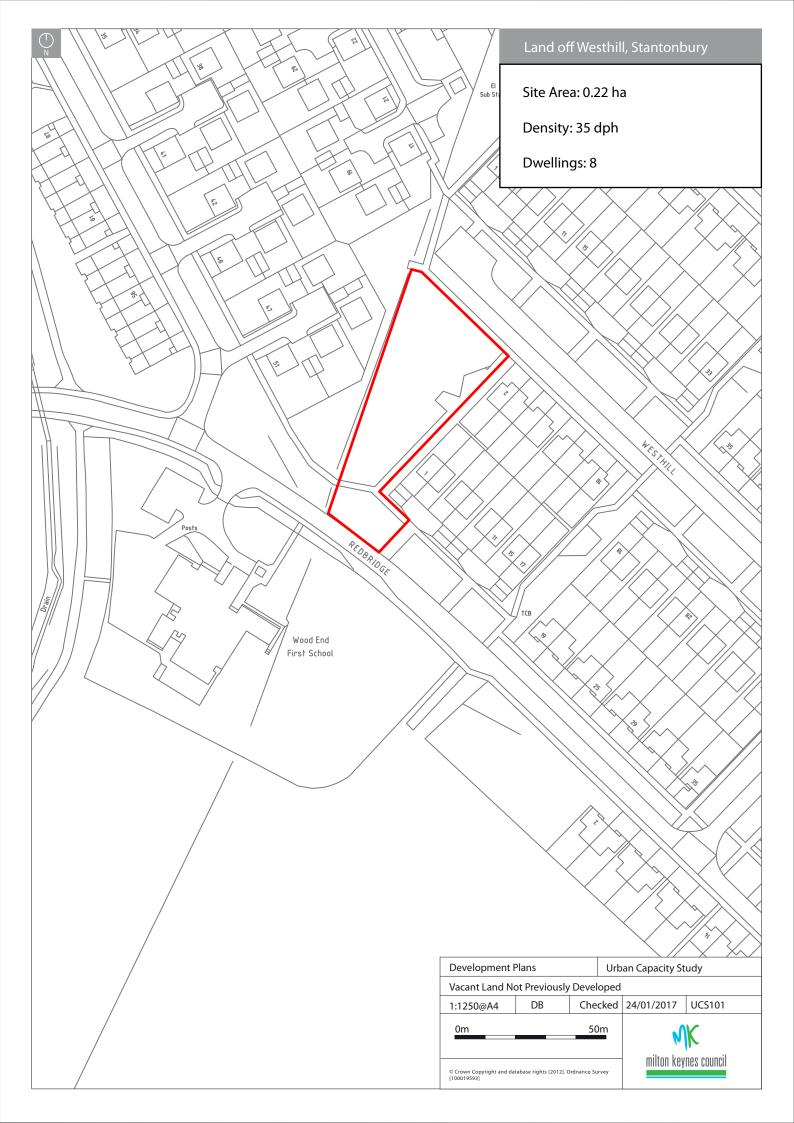


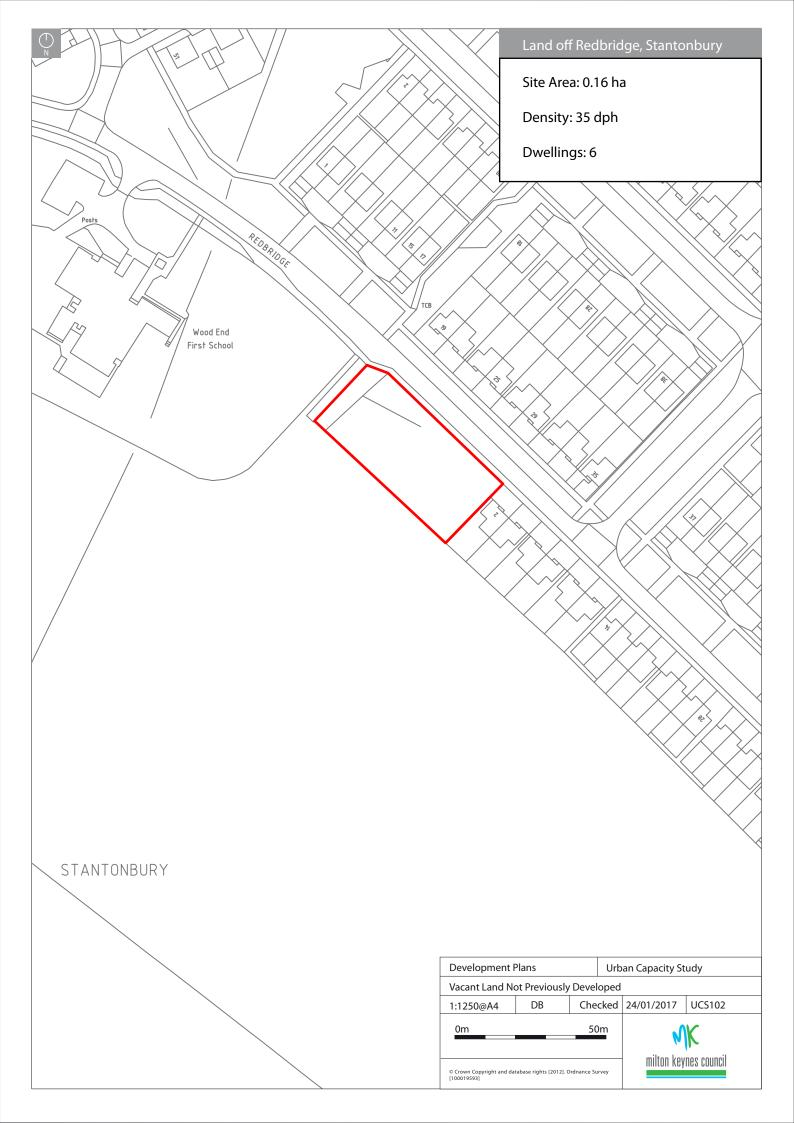


Sta Igg 77 7 8 7 9 9 9 9 9 9 9 9 9 9 9 9 9 9 9	Land off Engaine Shenley Church	e Drive, End
$\begin{array}{c c c c c c c c c c c c c c c c c c c $	Site Area: 0.22 ha Density: 35 dph Dwellings: 8	a
a JJ K J K J K K K K K K K K K K K K K K		
ENGAINE DRIVE	66	
50 50 50 50 50 50 50 50 50 50 50 50 50 5		
8 8 8 8 8 8 8 8 8 8 8 8 8 8		
Developm Vacant Lar 1:1250@A Om	nd Not Previously Developed	
	t and database rights [2012]. Ordnance Survey	MK milton keynes council

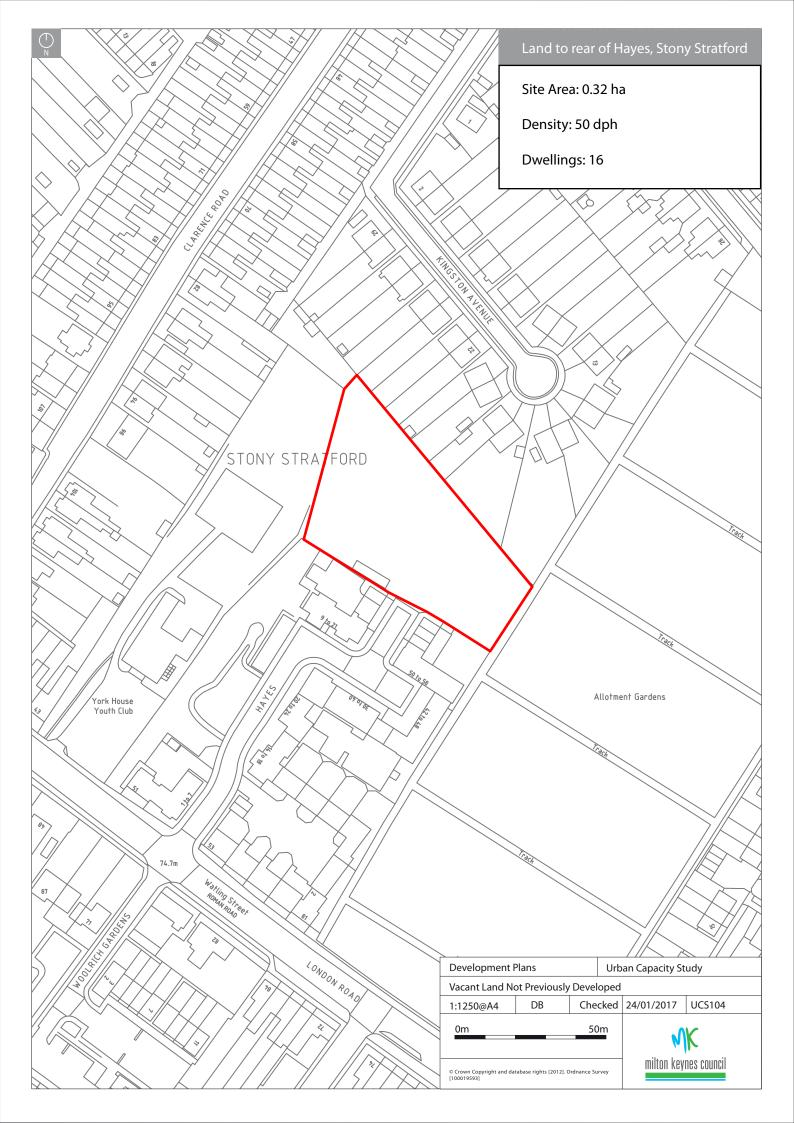


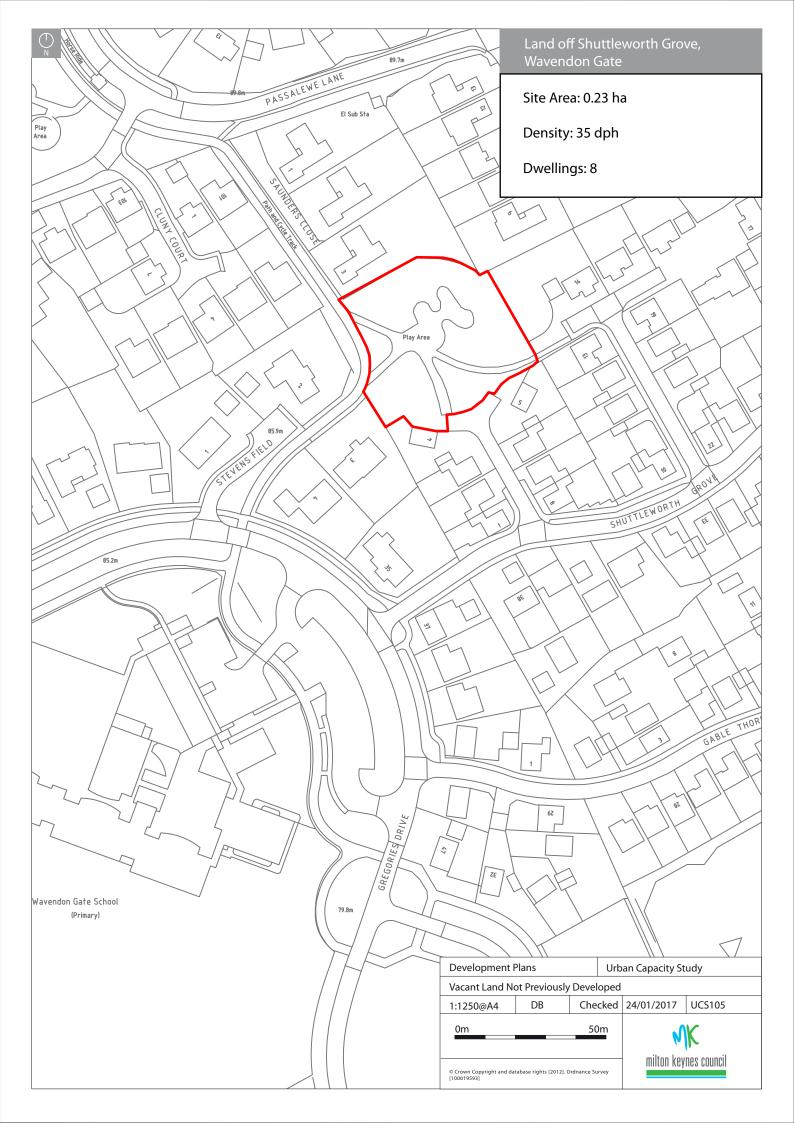






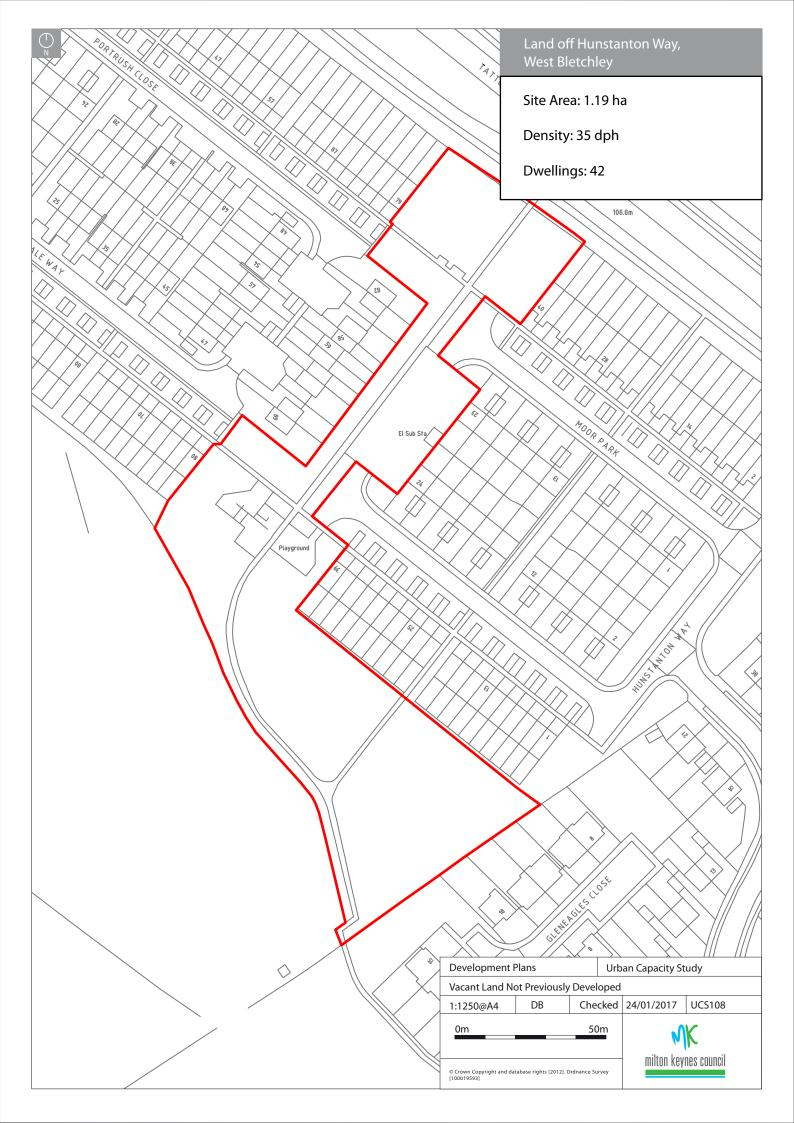


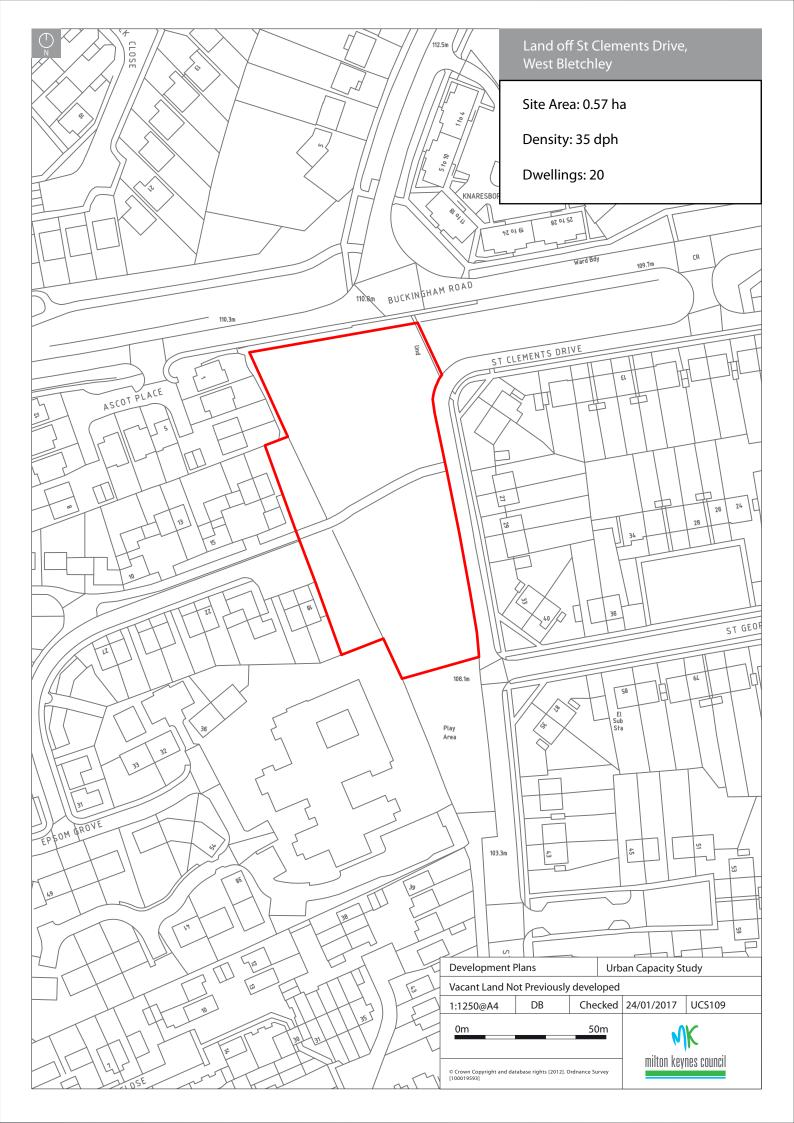


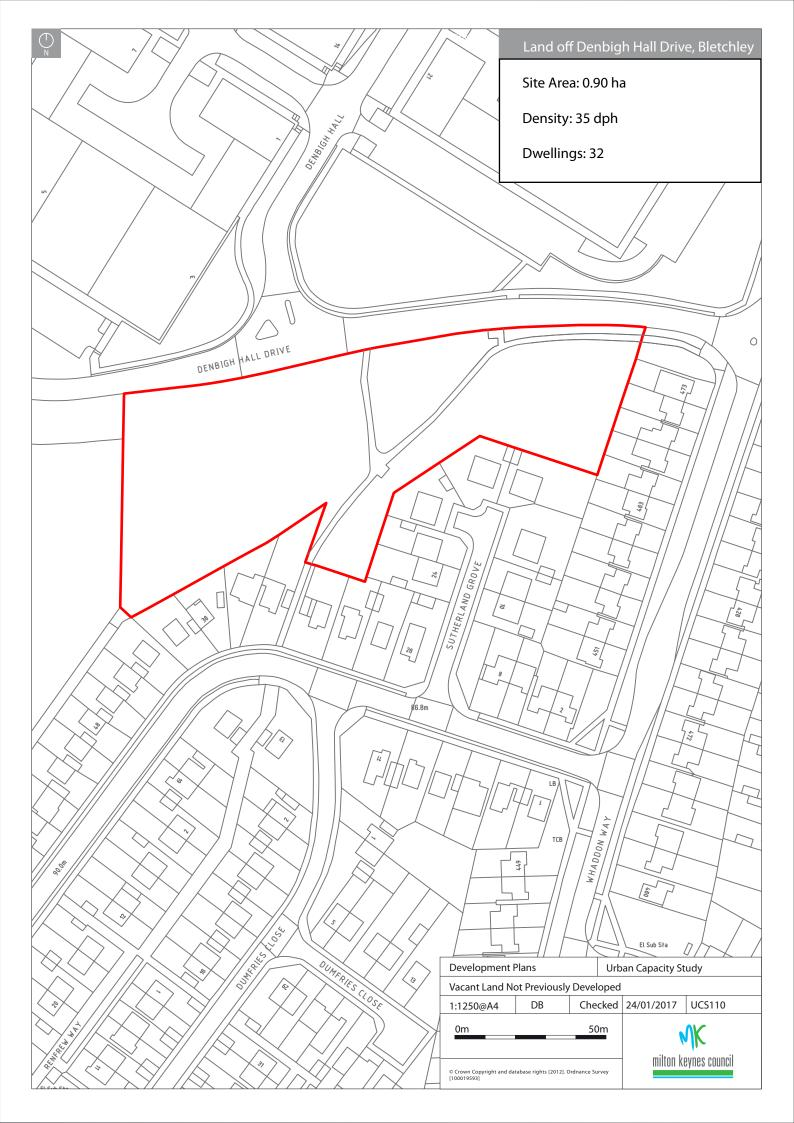












	Land off Hodge Lea Lane, Hodge Lea	
	Site Area: 0.35 ha	
WAY	Density: 35 dph	
MILLERS WAY	Dwellings: 12	
H $H//H$		
FB FB	Reeves Croft	
HoDGE	LEA LANE	
	Path and Cycle Path	
Grangers Croft	Play Area Merting ace	
s croft is a line of the second secon		
	GOLSPIE CROFT	
<u>A</u> 5		
	Development Plans Urban Capacity Study	
	Vacant Land Not Previously Developed 1:1250@A4 DB Checked 24/01/2017 UCS111	
	0m 50m VC	
	Crown Copyright and database rights [2012]. Ordnance Survey (100019593]	

